THE EVOLUTION OF THE U.S. BOARD ON GEOGRAPHIC NAMES

Sandra Shaw



Executive Order 399

It is hereby ordered that there be added to the duties of the United States Board on Geographic Names...... the duty of determining, changing, and fixing place names within the United States and insular possessions, and...... all names.....suggested for any place by any officer or employee of the Government shall be referred to said Board for its consideration and approval before publication.

In these matters, as in all cases of disputed nomenclature, the decisions of the Board are to be accepted by the Departments of Government as the standard authority.

THEODORE ROOSEVELT THE WHITE HOUSE, *January 23, 1906.*

Executive Order 493

The official title of the United States Board on Geographic Names is changed to United States Geographic Board. In addition to its present duties, advisory powers are hereby granted to this board concerning the preparation of maps compiled, or to be compiled, in the various bureaus and offices of the Government, with a special view to the avoidance of unnecessary duplications of work; and for the unification and improvement of the scales of maps, of the symbols and conventions used upon them, and of the methods of representing relief. Hereafter, all such projects as are of importance shall be submitted to this board for advice before being undertaken.

THEODORE ROOSEVELT THE WHITE HOUSE, August 10, 1906.

U. S. Geographic Board

1906 - 1934

Conventional Signs adopted by the U.S. Geographic Board

BOUNDARIES, MARKS, AND MONUMENTS

National, State, or Province Line
Gounty Line
Givil Township, District,
Reservation Line
Land-Grant Line
Gity, Village, or Borough
Gemetery, Small Park, etc.
Township, Section, and Quarter Section Lines (any one for township line alone, any two for township and section lines
Township and Section Corners Recovered_+
Boundary Monument
Triangulation Station
Bench mark
U. S. Mineral Monument

Conventional Signs

	DRAINAGE	
Streams i	n general	
Intermitte	nt Streams	(======================================
Lake or F	Pond in general without tint, waterlining, etc.)	
Salt Pond	(broken shoreline if intermittent)	
Intermitte	ent Lake or Pond	
Spring		
	Rapids	American

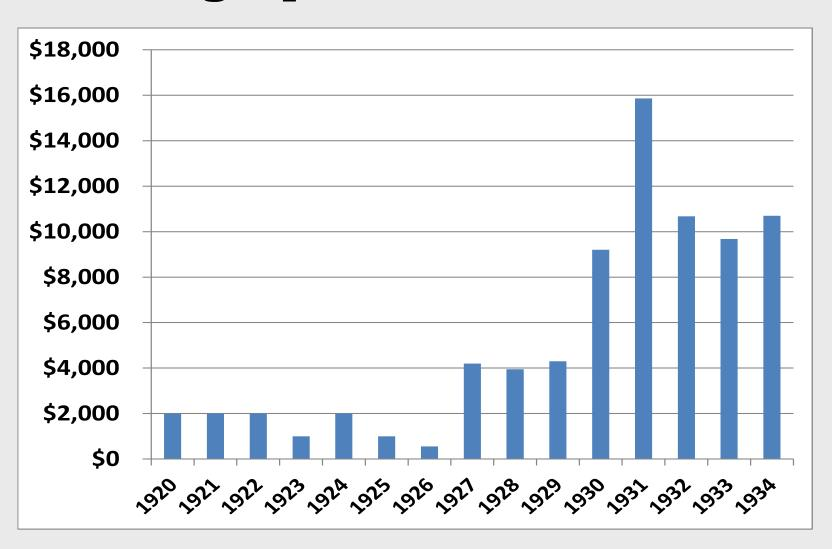
Confusing Names




U.S. Geographic Board OUTREACH

- Advisory Board
- State Names Authorities
- National Names
 Authorities

Direct Appropriations U.S. Geographic Board 1920-1934



U. S. Geographic Board June 1932



UNITED STATES GEOGRAPHIC BOARD

FIRST REPORT ON **FOREIGN** GEOGRAPHIC NAMES

PREPARED BY THE COMMITTEE ON FOREIGN GEOGRAPHIC NAMES

1932



UNITED STATES GOVERNMENT PRINTING OFFICE WASHINGTON: 1932

HOW TO SPELL FOREIGN NAMES

Geographic Board Lists 2500 of Them

DON'T SAY "RIO GRANDE RIVER,"
U. S. GEOGRAPHIC BOARD WARNS

Report Setting Americans Straight on 2,500 English Spellings of Foreign Names Is Issued.

Executive Order 6680 U.S. Geographic Board Abolished

Now, therefore, by virtue of and pursuant to the authority vested in me by the aforesaid section 16 of the act of March 3, 1933, it is ordered that the United States Geographic Board be, and it is hereby, abolished; and it is further ordered that all of the functions of said Board, together with its chairman, secretary, and clerkstenographer, records, supplies, equipment, and property of every kind, and unexpended balances of appropriations, be, and they are hereby, transferred to the Department of the Interior to be administered under the supervision of the Secretary of the Interior.

Hoover Dam or Boulder Dam?



U.S. Board on Geographical Names

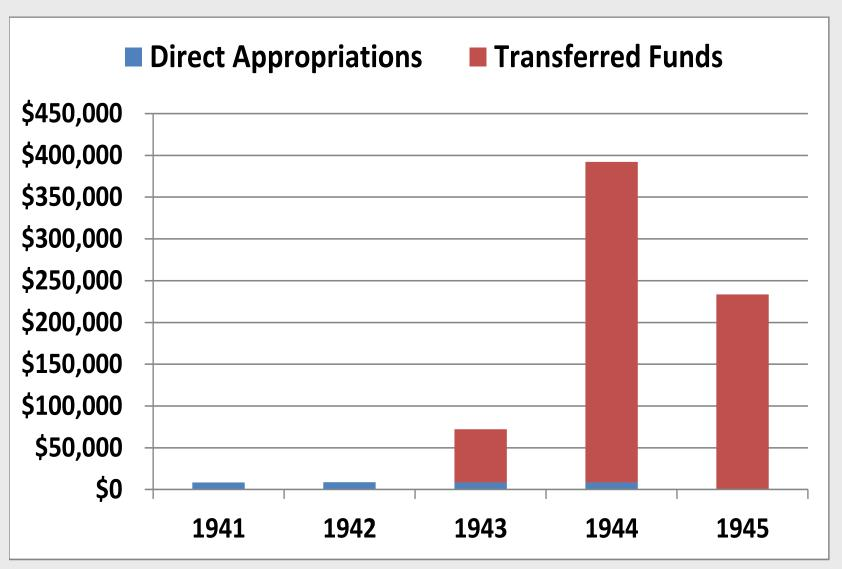
Division of Geographic Names


+

Advisory Committee on Geographic Names

Funding of Division of Geography

Fiscal Years 1941 - 1945





I was "about the only geographer around; so the Secretary of Interior picked me."

U.S. Board on Geographical Names

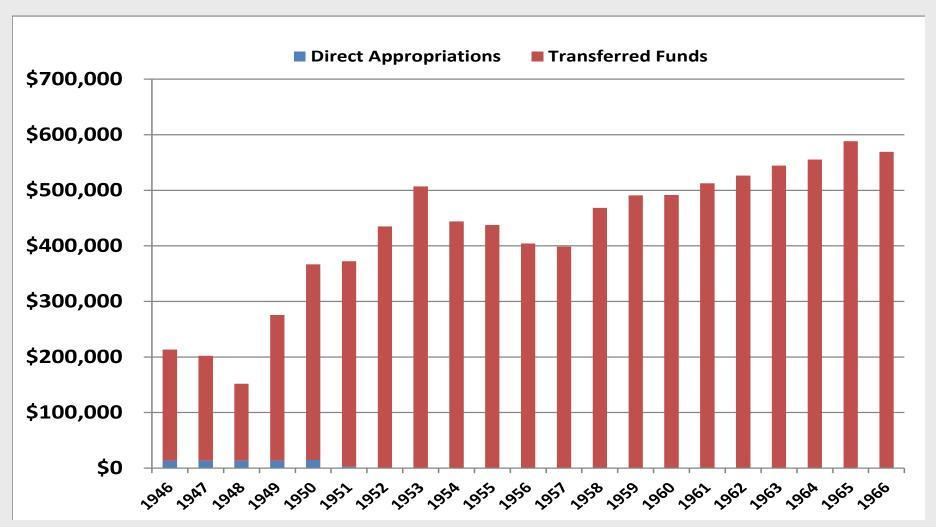
Division of Geography

+

Advisory Committee on Geographic Names

Funding of the Office of Geography

Fiscal Years 1946-1966



Public Law 242 - 80th Congress

To provide a central authority for standardizing geographic names for the purpose of eliminating duplication in standardizing names among the Federal departments, and for other purposes. Be it enacted by the Senate and House of Representatives of the United States of America in Congress assembled, That the Secretary of the Interior, hereinafter called the Secretary, conjointly with the Board on Geographic Names, as hereinafter provided, shall provide for uniformity in geographic nomenclature and orthography throughout the Federal Government. The Secretary may exercise his functions through such officials as he may designate, except that such authority as relates to the final approval or review of actions of the Board on Geographic Names shall be exercised by him, or his Under or Assistant Secretaries.

U.S. Board on Geographic Names 1947

James B. Hunt, Chairman Standing Committees

Executive

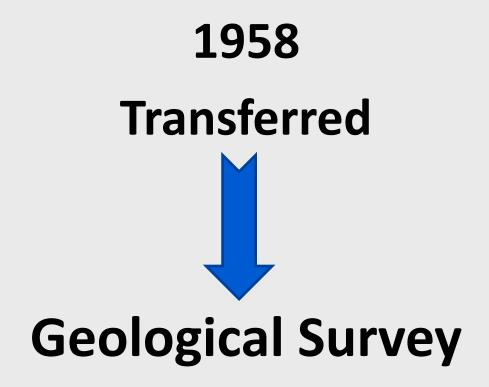
Domestic Names

Foreign Names

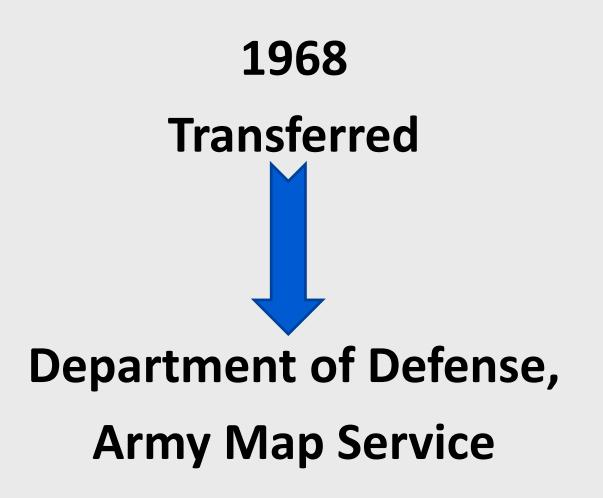
Publications

U.S. BOARD ON GEOGRAPHIC NAMES

Domestic Names Functions



Foreign Names Functions



THE EVOLUTION OF THE U.S. BOARD ON **GEOGRAPHIC NAMES**

